

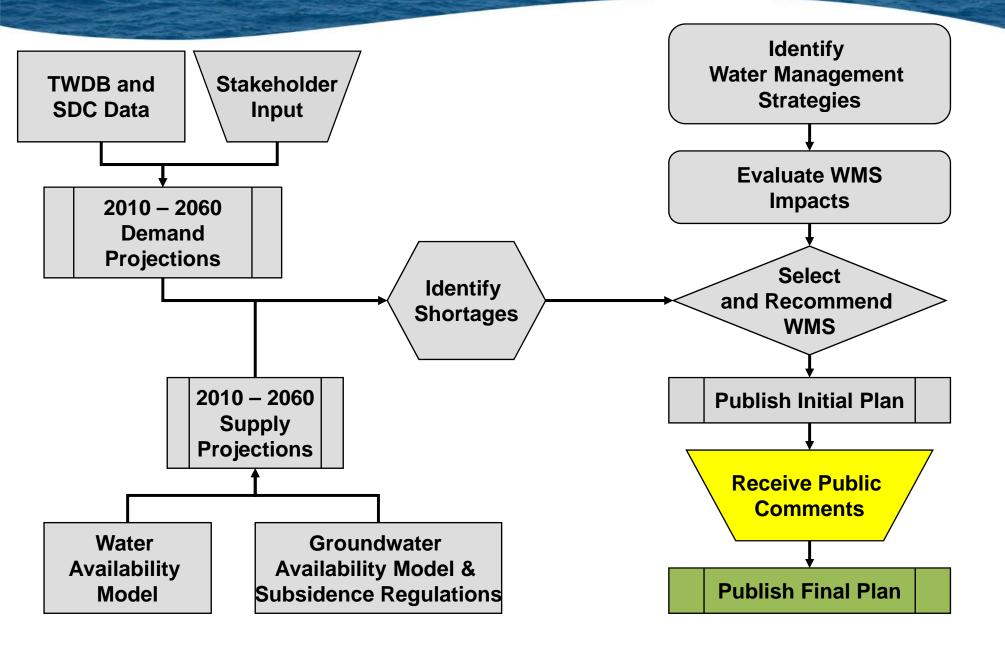
Region H Water Planning Group Public Hearing for 2011 Initially Prepared Plan April 7, 2010 Lone Star Convention and Expo Center, Conroe

## **Regional Water Plan Overview**

- Region H Overview
- Population and Water Demand Projections
- Water Supply Estimates
- Water Management Strategies
- Protection of Water Resources
- Unique Stream Segments & Reservoirs
- Administrative, Regulatory and Legislative Recommendations
- Infrastructure Financing Survey and Recommendations
- Special Studies

## **Regional Water Planning Process**

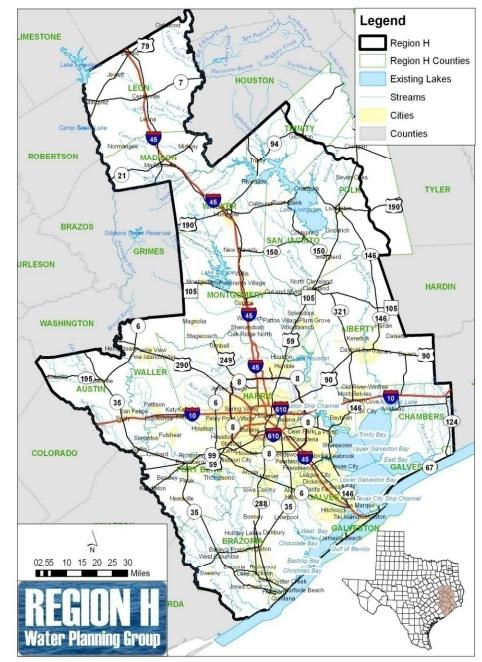




## **Regional Water Planning**



- 16 Planning Regions
- Region H
  - 15 Counties
  - 3 River Basins
  - 4 Coastal Basins
  - 2 Major Aquifers
  - 4 Minor Aquifers
- 50-year water plan (2010-2060), updated every 5 years
  - Previous Plans: 2001 and 2006
- State Water Plan published one year after final regional plans

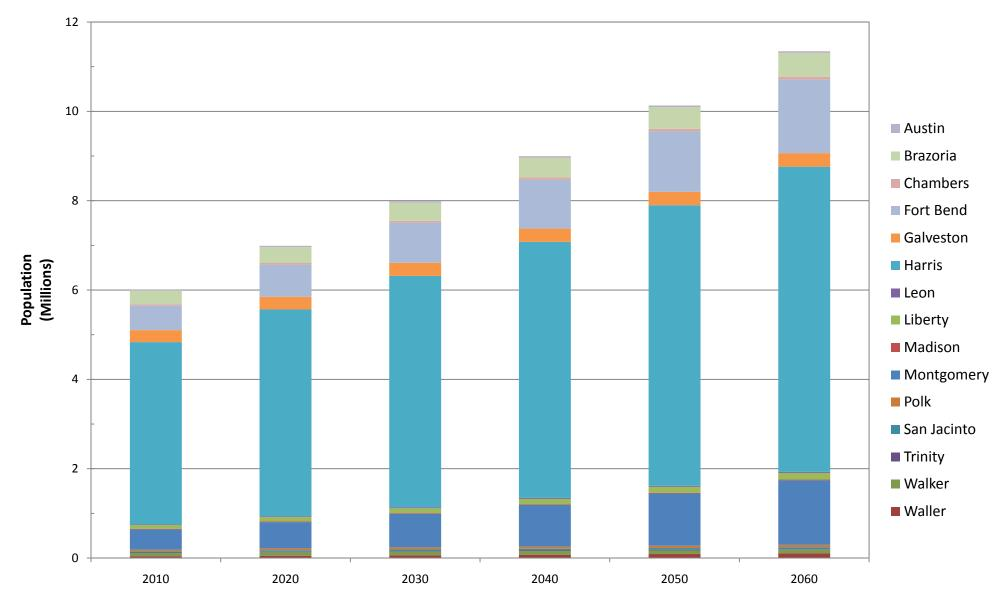


## Population and Water Demand Development

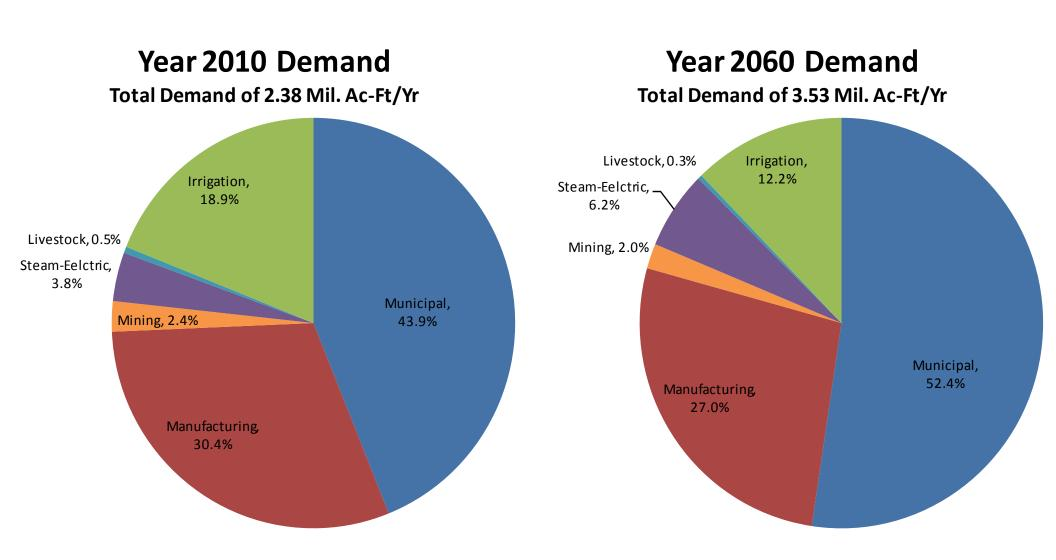
- **REGION H** Water Planning Group
- Revision to values in the 2006 Regional Water Plan
- Updated population and associated demand with data from various sources:
  - State Data Center
  - Texas Water Development Board
  - Individual communities and water authorities
- Approved by Region H in public meetings
  - May and July, 2009
- Approved by Texas Water Development Board in October, 2009

## **Population Growth**





## Demand Comparison – 2010 and 2060



Water Planning Group

## **Available Water Supplies**

#### REGION H Water Planning Group

#### • Supplies determined by

- Surface Water Availability Model (drought of record)
- Groundwater Availability Model or local regulations

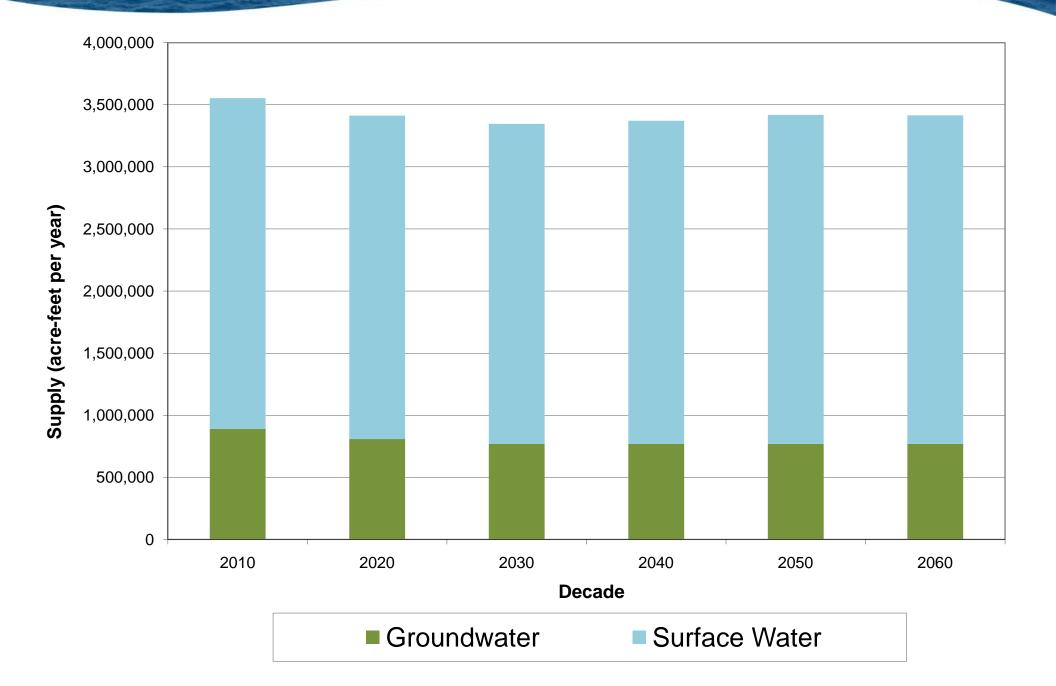
## Total Existing Supplies

- 3,561,017 acre-feet per year
- 75% surface water
- 25% groundwater

#### 2060 Available Supplies

- 3,415,860 acre-feet per year
- Groundwater use reduced by regulation
- Reservoir storage reduced by sedimentation

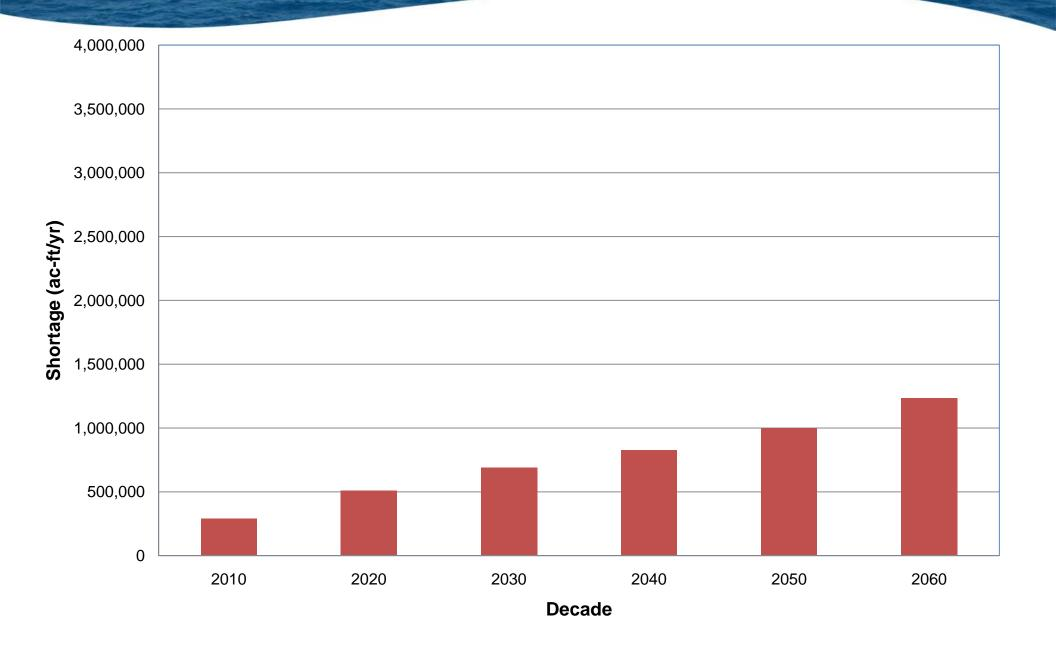
## **Existing and Projected Water Supplies**



Water Planning Group

# **Projected Supply Deficit**





#### Conservation Strategies

- Industrial
- Irrigation
- Municipal
- Contractual Strategies
  - Contracts to water users (WUGs)
  - Contracts among water providers (WWPs)
- Groundwater Strategies
  - Expanded Use of Groundwater
  - Interim Groundwater Use
  - New Groundwater Wells for Livestock

#### Groundwater Reduction Plans

- City of Houston
- North Harris County Regional Water Authority
- Others

#### Reservoir Strategies

- Allen's Creek Reservoir
- Gulf Coast Water Authority Off-Channel Reservoir
- Millican Reservoir
- Permit Strategies
  - Brazos River Authority System Operations
  - Houston Bayous Permit



- Reuse Strategies
  - Houston Indirect Wastewater Reuse
  - Wastewater Reclamation for Industry
  - Wastewater Reclamation for Municipal Irrigation
  - Others
- Infrastructure Strategies
  - Luce Bayou Transfer
  - COH, NHCRWA, WHCRWA, CHCRWA, and NFBWA Transmission and Distribution Systems
  - CLCND West Chambers County System
  - Others



- Brazoria County Interruptible Supplies
- Brazos Saltwater Barrier



# Major Water Management Strategies



Major WMS	Sponsor	Selected Strategy	Projected	2010	2020	2030	2040	2050	2060
			Start Decade	Total Allocated (ac-ft/yr)					
Reservoirs									
Allens Creek Reservoir	BRA / Houston	Y	2020		76,441	93,688	97,954	99,580	99,650
GCWA Off-Channel Reservoir	GCWA	Y	2030			39,500	39,500	39,500	39,500
Millican Reservoir (Panther Creek Dam)	BRA	Y	2040		_	_	11,627	58,351	120,994
Contractual Strategies									
TRA to Houston Contract	TRA / Houston	Y	2030		-	116,738	123,524	123,524	123,524
TRA to SJRA contract	TRA / SJRA	Y	2040	-	-	-	7,935	39,096	76,476
Reclamation/Reuse									
Houston Indirect Wastewater Reuse	Houston	Y	2040				66,420	114,679	128,801
NHCRWA Indirect Wastewater Reuse	NHCRWA	Y	2040		-	_	7,300	16,300	16,300
Wastewater Reclamation for Industry	Houston, Manufacturing	Y	2060	-	-	-	-	-	67,200
Permit Strategies / Other									
Brazoria Interruptible Supplies for Irrigation	GCWA	Y	2010	104,977	86,759	64,000	64,000	64,000	64,000
BRA System Operations Permit	BRA	Y	2020		6,621	18,870	25,350	25,350	25,350
Interim Strategies	NA	Y	2010	45,512	_	_		_	-
Total				150,489	169,821	332,796	443,610	580,380	761.795

## **Protection of Water Resources**



- Water Conservation
  - Recommended as the first strategy
  - Applied to meet projected shortages
- Strategy Selection Process
  - Yield and environmental impacts were considered with the unit cost of water
- Existing Supplies
  - Utilized prior to recommending new water supply projects
- Reuse
  - Included in Fort Bend, Harris County and Montgomery
  - Recommended in lieu of additional imports/reservoirs

## **Unique Stream Segments**

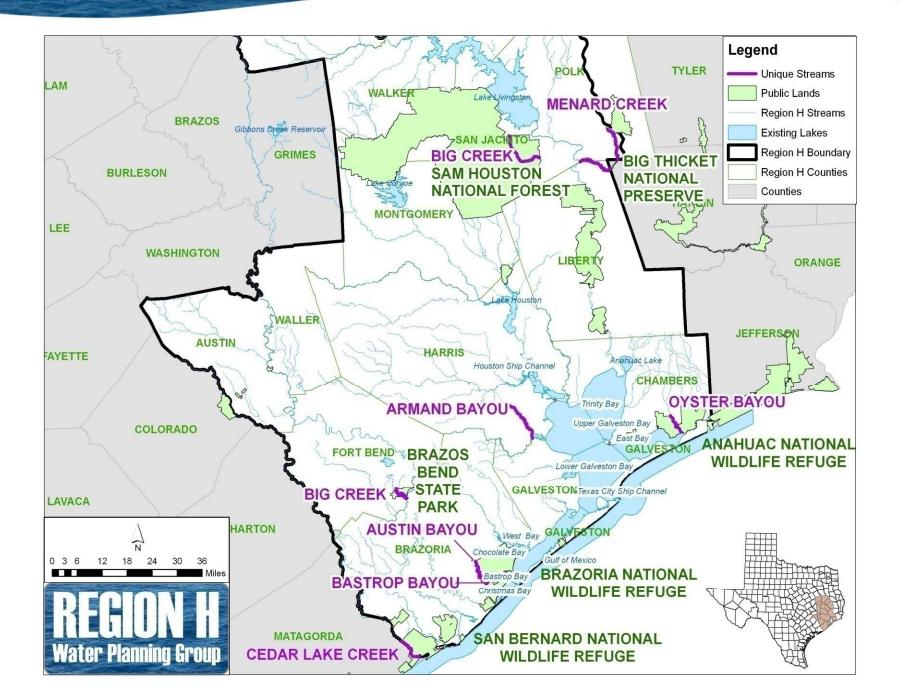


- Eight stream segments were selected in 2006 and adopted by Texas Legislature:
  - Armand Bayou
  - Austin Bayou
  - Bastrop Bayou
  - Big Creek (Fort Bend)

- Big Creek (San Jacinto)
- Cedar Lake Creek
- Menard Creek
- Oyster Bayou
- 2011 Regional Water Plan retains the designations for these sites

## **Unique Stream Segments**







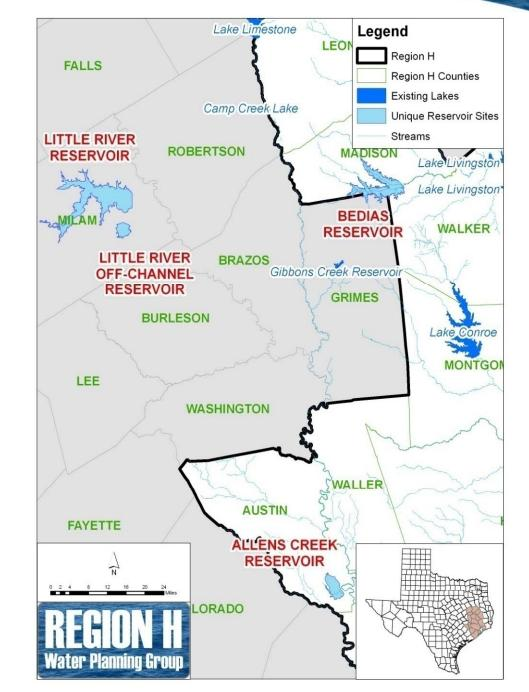
- 2011 Regional Water Plan includes five Unique Reservoir Sites
  - Four already designated
    - Allens Creek Reservoir 2011 Selected Strategy
    - Little River Reservoir
    - Little River Off-Channel Reservoir
    - Bedias Reservoir
  - One recommended for designation
    - Millican Reservoir 2011 Selected Strategy

# **Unique Reservoir Sites**



# **Designated Sites**

- Allens Creek Reservoir
  - Strategy in 2001, 2006, and 2011 RWPs
  - Austin County
- Little River Reservoir
  - Strategy in 2001 RWP
  - Milam County
- Little River Off-Channel
  - Strategy in 2006 RWP
  - Milam County
- Bedias Reservoir
  - Strategy in 2001 RWP
  - Grimes, Madison, and Walker Counties

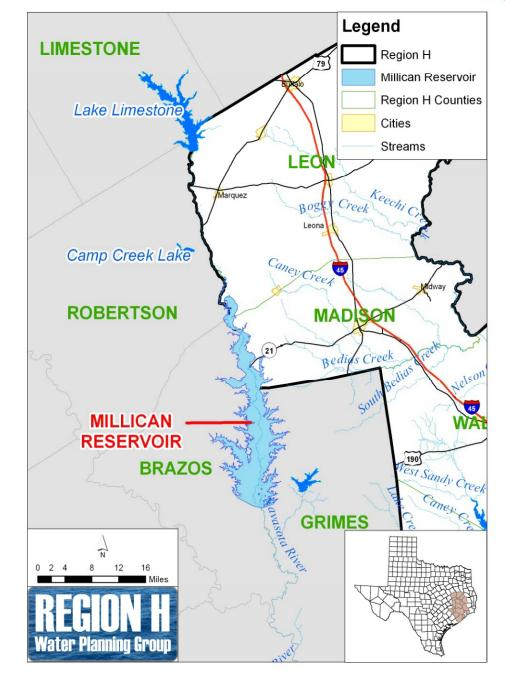


# **Unique Reservoir Sites**



## Millican Reservoir

- Not yet designated by Texas Legislature
- Recommended in 2011 Region H Plan
- Location:
  - Primarily Brazos, Grimes, and Madison Counties
  - Located on Navasota River
- Yield: 194,500 afy
- Capital Cost:
  - \$1,159,907,000





- Retained 15 Recommendations from 2006 Plan
  - 3 Administrative and Regulatory Recommendations
  - 12 Legislative Recommendations
- One New Legislative Recommendation
  - Direct the State Demographer's Office to explore the potential changes in population distribution made possible by rapid advancements in information technology.



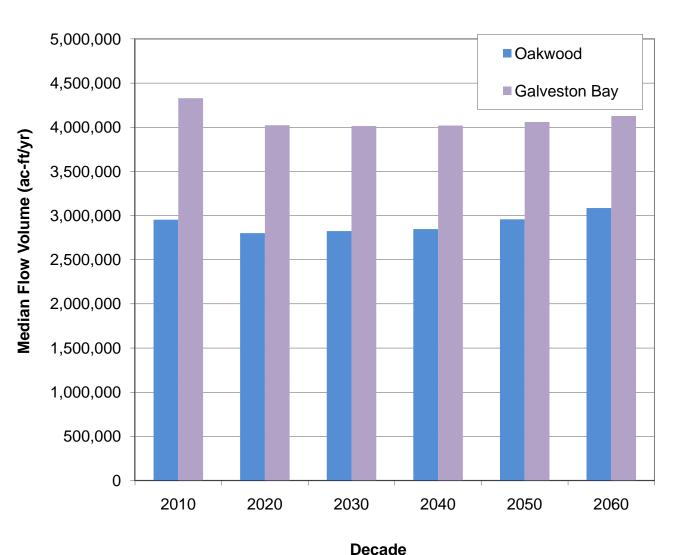
Infrastructure Funding Requirements

- Capital Costs for the 2011 Region H Water Plan
   Estimated at \$12.9 Billion (2008 Dollars)
- Water Infrastructure Financing (WIF) Survey
  - 2011 Survey will utilize TWDB Web based tool
  - Objectives:
    - Determine number of entities with finance needs
    - Identify infrastructure costs that cannot be financed locally
    - Summarize each WIF project and location in Plan



## Impacts of 2006 Strategies to Galveston Bay

- Modeled Impacts
  Over Time (2010 2060)
- Considered Upstream Impacts
- Near-term reductions in flow offset by higher return flows in longterm
- Mitigate increased water usage in later decades



## Special Studies in the 2011 Plan

## Water Conservation

- Conservation Survey
  - Included municipal, industrial and commercial conservation
  - Additional conservation plans obtained from TWDB
- Conservation Management Strategies
  - No change to Irrigation conservation strategies from 2006 RWP
  - WUG specific strategies where applicable
  - 3-tiered municipal strategy based on WUG size for other municipal WUGs
  - Conservation used to address over 200 WUG shortages

## Public Comment on the IPP

#### • IPP Available:

- http://www.regionhwater.org
- County Clerk's Office in each county
- Depository library in each county

#### Public Hearings

- Tuesday, March 30th @ 6:30 PM Houston
  - Houston-Galveston Area Council
- Thursday April 1<sup>st</sup> @ 6:30 PM- Madisonville
  - Truman Kimbro Convention Center
- Wednesday, April 7th @ 10:00 AM Conroe
  - Lone Star Convention and Expo Center



## Public Comment on the IPP

- Taking comments through:
  - <u>5:00 PM June 8, 2010</u>

#### Please submit comments to:

- Hon. Mark Evans
  Chair, Region H Water Planning Group
  c/o San Jacinto River Authority
  P.O. Box 329
  Conroe, TX 77305-0329
- J. Kevin Ward
  Executive Administrator
  Texas Water Development Board
  P.O. Box 13231
  Austin, TX 78711-3231





# Questions and Comments